

## **Aspen Fire Protection District**

**August 30, 2023 | 420 E. Hopkins** 

Ali Hammond
Director of Community Wildfire Resilience
ali.hammond@aspenfire.com | 970-452-7489



### **All Things Wildfire**

- Setting the scene
- What is Aspen Fire doing?
- What can <u>you</u> work on?
- Q&A with public safety panelists

### **Rapid Smoke Detection Cameras**

**Pano AI** uses artificial intelligence to rapidly detect smoke, triangulate its location, and communicate with first responders.







# What factors can help a wildfire get out of control?

### **Colorado: Wildfires in Context**

- Fire experts in the West agree Wildfires are getting worse, especially the past 3-5 years.
- Challenges: fuel load on the ground from fire suppression
  - Factors: Winds, housing density, overgrown forests, slope/aspect/terrain, population growth, bark beetles, drought

#### **Top 10 CO Fires by Acreage**

Rank	Fire	Acres	Year
1	Cameron Peak	208,913	2020
2	East Troublesome	193,812	2020
3	Pine Gulch	139,007	2020
4	Hayman	137,760	2002
5	Spring Creek	108,045	2018
6	High Park	87,284	2012
7	Missionary Ridge	70,285	2002
8	West Fork	58,570	2013
9	416	54,129	2018
10	Papoose	49,628	2013

List from dfpc.colorado.gov



## **Aspen Fire Protection District**



- 5 fire stations
- 87 square miles (~55,680 acres)
- \$56.9 Billion in assessed property value

**What is our realistic** 

immediate response capacity?

Preparedness makes a huge difference.



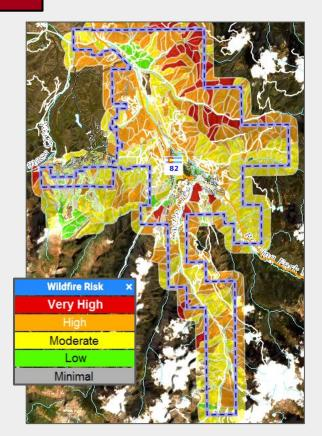
## wildfires?

What is happening locally to address

### **Homeowner Mitigation Resources**

### **Aspen Fire provides:**

- Risk Assessments
- Wildfire risk mapping
- Education & resources
- Project coordination
- Community Chipping Program







### LANDSCAPE TREATMENTS

### Aspen Fire is facilitating

- Prescribed burns
- Early Detection
- Bark Beetle MCH treatments





### **Prescribed Fire**



2022 - 900 Acres Treated in HC 2023 - 750 Acres Treated in CC



## **Chipping Program**





## **Roaring Fork Valley Wildfire Collaborative**

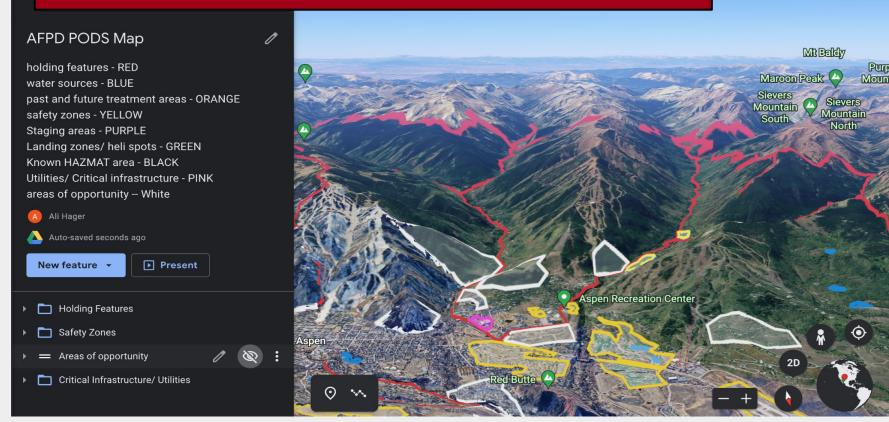
#### **Partners:**

- Aspen Institute
- City of Aspen Town of Snowmass Village Town of Basalt
- Town of Marble
- Town of Carbondale
- City of Glenwood Springs
- Pitkin County

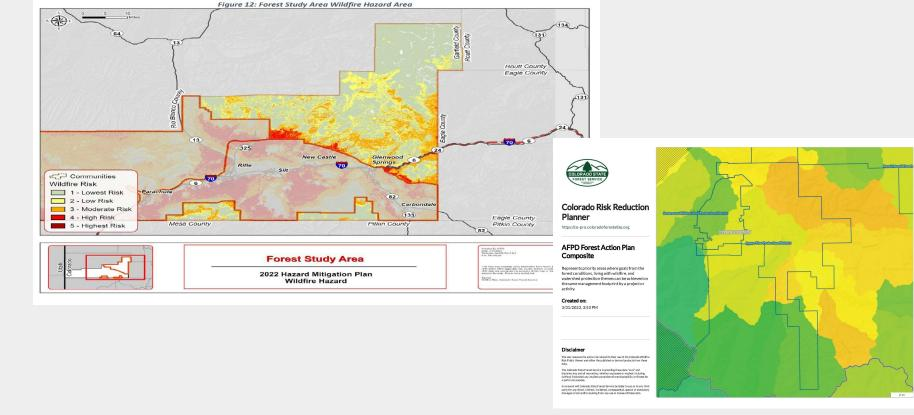
- Eagle County
  Garfield County
  Gunnison County
  Aspen Fire Protection District
  Roaring Fork Fire & Rescue
  Carbondale & Rural Fire Protection District
- Glenwood Springs Fire Department US Forest Service
- Bureau of Land Management CO State Forest Service
- CO Parks & Wildlife
- CO Division of Fire Prevention & Control
- CO Fire Commission

- National Forest Foundation
- Fire Adapted Colorado (FACO)
- CO Timber Industry Association
- Aspen Center for Environmental Studies
- Aspen Valley Land Trust
- Wilderness Workshop
- Aspen Skiing Company
- Sunlight Ski Area
- Holy Cross Cattlemen's' Association
- Watershed Biodiversity Initiative
- Middle Colorado Watershed Council
- Mount Sopris Conservation District
- Roaring Fork Conservancy
- 10th Mountain Huts
- TriColor Radio (Spanish Language)
- Ruedi Water & Power
- Holy Cross Energy
- Colorado Springs Utilities
- ....and growing!

### **Potential Operational Delineations (PODS)**



## Maps, maps, maps!



Whose job is it to keep you safe?

## to handle.

The scope & scale is bigger than our capacity

Do your part so we can do ours.

### Which is most likely to cause a <u>home ignition</u>?

- A. An ember from a wildfire a mile away
- B. The active flame front moving through your area
- C. Lightning strike



# What would you wish you'd done ahead of time?


Think like a firefighter.

Think like an ember.

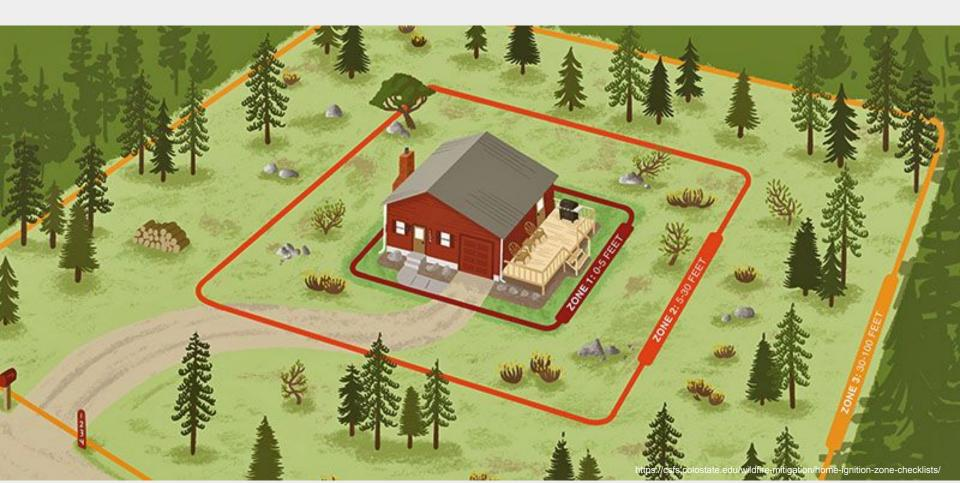
## **Home Hardening**

#### Wildfire-Resistance: Make the "RIGHT" Choices





## **Defensible Space**








"Fuels Reduction," not "Clear-Cutting"


## Not all fuels are created equally:





## Mitigation Makes A Difference

Long Mesa Fire, 2002



## El Jebel

Lake Christine Fire, 2018



### **Evacuations:**

- Know what you need to bring
- Make a plan ahead of time with your family
- Leave early
- Have a contingency plan
- Sign up at <u>www.PitkinAlert.org</u>
- Download Reachwell App for translation

## **Contingency Planning**





### **Getting Involved: Community Effort**

- Create defensible space: participate in Aspen Fire's community chipping program.
- Talk to your HOA about roadside fuels.
- Become a neighborhood ambassador.
- Talk to your elected officials.
- Help fund a program that is meaningful to you.

"Community resilience means living with fire and proactively reducing its destructive consequences."

# For more info, visit Aspenfire.com/wildfire or contact:

Ali Hammond
Director of Community Wildfire Resilience
ali.hammond@aspenfire.com or (970) 452-7489

## Panel Q&A

### **Panelists**

Moderator: Rick Balentine, Aspen Fire Chief

#### Panelists:

Michael Buglione, Pitkin County Sheriff

Jim Genung, Upper Colorado River Interagency Fire Management, US Forest Service Deputy Fire Management Officer

Jake Spaulding, Aspen Fire Wildfire Battalion Chief

Bill Linn, Aspen Police Department Assistant Chief

Parker Lathrop, Pitkin County Sheriff's Office Chief Deputy of Operations

Claudia Kirby, Western Colorado Red Cross

Valerie Carlin, West Mountain Regional COAD (Community Organizations Active in Disaster)

## **Fire Warden**



## El Jebel

Lake Christine Fire, 2018















### No service?

Tune in to **Aspen Public Radio** at **91.5 FM** in Aspen and **88.9FM** anywhere in the valley, when the power goes out or internet is down, for live, up-to-the-minute information.

## THE SIX P'S



## IN CASE IMMEDIATE EVACUATION IS REQUIRED, REMEMBER:

- People and pets
- Papers, phone numbers, and important documents
- Prescriptions, vitamins, and eyeglasses
- Pictures and irreplaceable memorabilia
- Personal computer hard drive and disks
- Plastic (credit cards, ATM cards)

and cash



"We need trained volunteers to help respond to live incidents"

